

Penn Circle Two Way Conversion Update



August 8, 2018


Urban Redevelopment Authority of Pittsburgh





Agenda

- 1. Background
- 2. Design Review
- 3. Q&A
- 4. Next steps



Ura | Community Interest

East Liberty Community Plan – Neighborhood Wide Revitalization Goals

- Repair the broken street grid
- Enhance pedestrian, cycling, transit, and driving experience through better streetscape design

East Liberty Circulation & Mobility Vision

- High Priority: Lack of protected Bike Lanes throughout neighborhood
- Priority: Many streets are too wide, resulting in vehicular speeding and large pedestrian

crossing distances

Series of Public and Stakeholder Meetings

Survey Returns from Previous Public Meeting:

Q3: Please rate the importance of the following elements to the project design:	
1 = not important ⇔ 7 = essential	Average
Conversion to two-way traffic	5.68
Changing the roadway classification	5.48
Urban development scale	5.54
Improved pedestrian accommodations	6.61
Bicycle lanes and facilities	6.33
On-street parking	3.03
Street trees	5.48
Green infrastructure	5.29
Supporting new development	5.11
Early implementation	4.81



Ura Penn Circle: Pre-2011



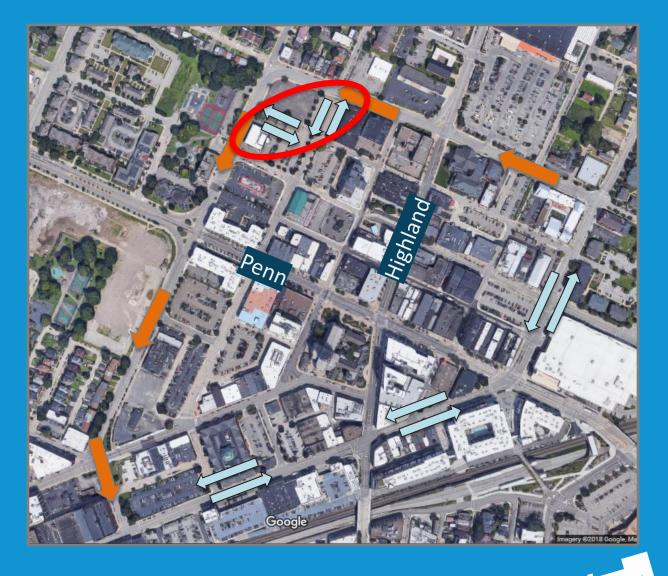
Here is the ura

Ura Penn Circle: 2011



Here is the ura

Ura Penn Circle: Phase 1 – Harvard Beatty – 2018/19

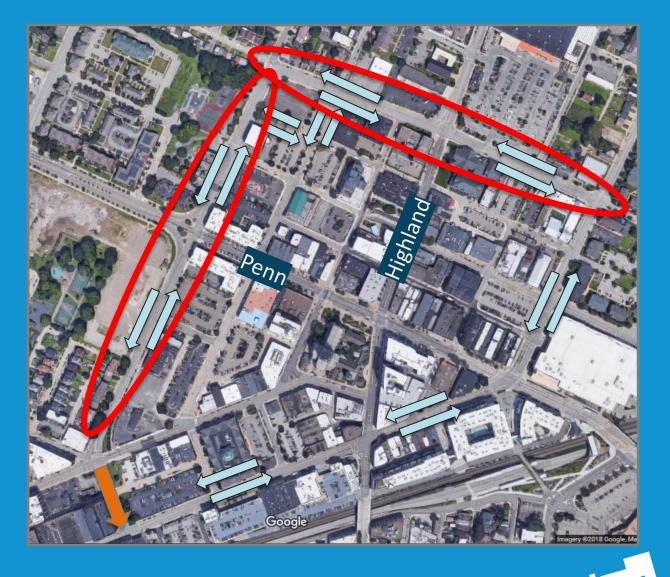


Here is the ura

Ura | Harvard-Beatty and Trek Development

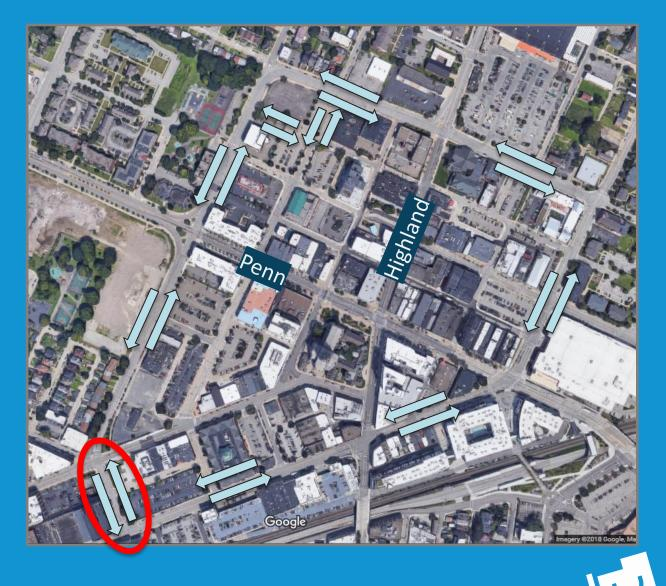


Ura Penn Circle: Phase 2 – Euclid Station – 2019/20



Here is the ura

Ura Penn Circle: Phase 3 – Euclid Station – 2020/21

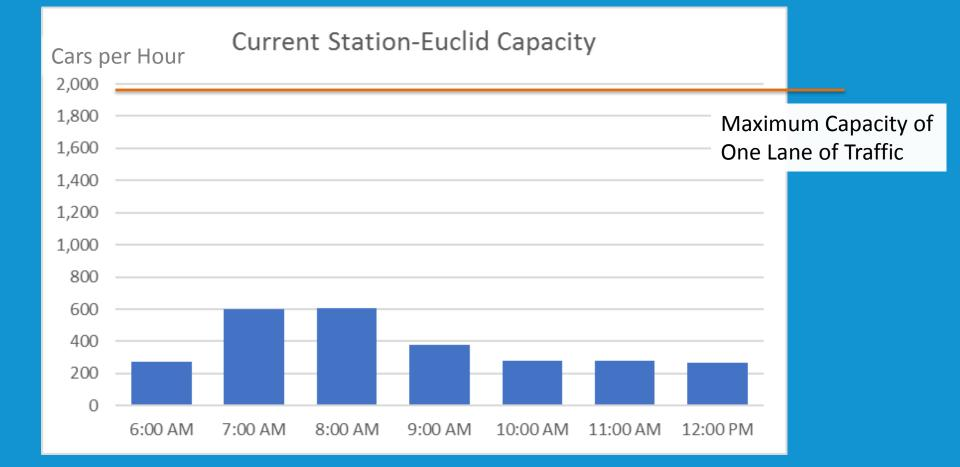


Here is the ura

Ura Existing Conditions



Ura Existing Conditions



Here is the <u>ura</u>

Ura Summary of Improvements

- 6,492 Square Feet of Additional Green Space
- 8,000+ Linear Feet of New Protected Bike Lanes
- 51 New Street Trees
- 3,900 Linear Feet of New Directional Lanes
- 10 Additional Parking Spaces
- 34 Total Striped Crosswalks






Ura Penn Circle: Current Overview

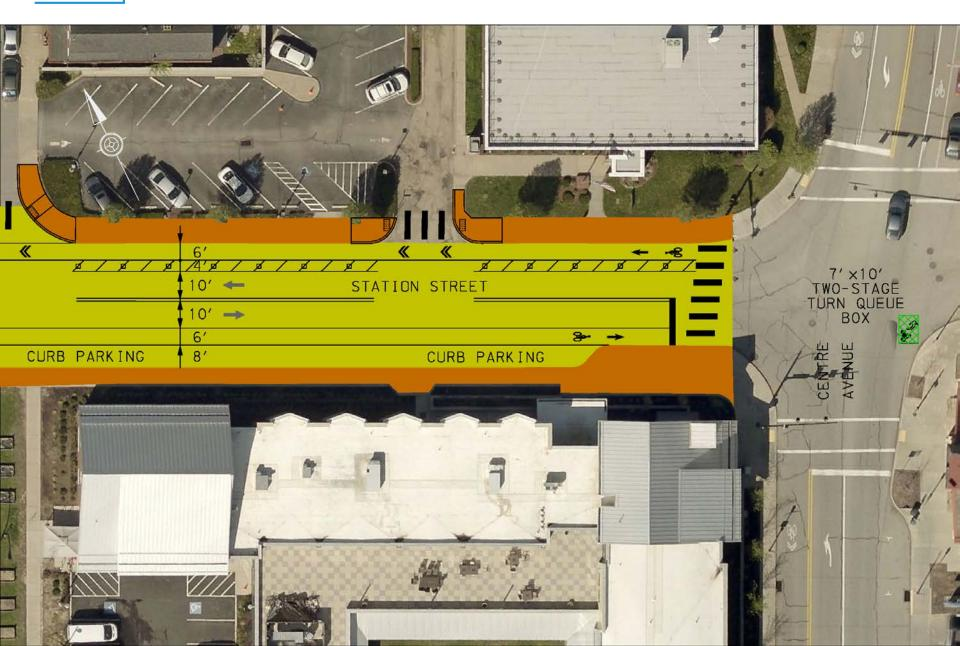


Here is the ura

Ura Before - Station Street Intersection with Centre Ave



Ura After - Station Street Intersection with Centre Ave




Ura Station Street Intersection with Aldino Street



Ura Station Street Intersection with Aldino Street




Ura | Before - Station Street Intersection with Highland Ave



Ura After - Station Street Intersection with Highland Ave




Ura Before - Euclid Ave Intersection with Station Street and Rural Street



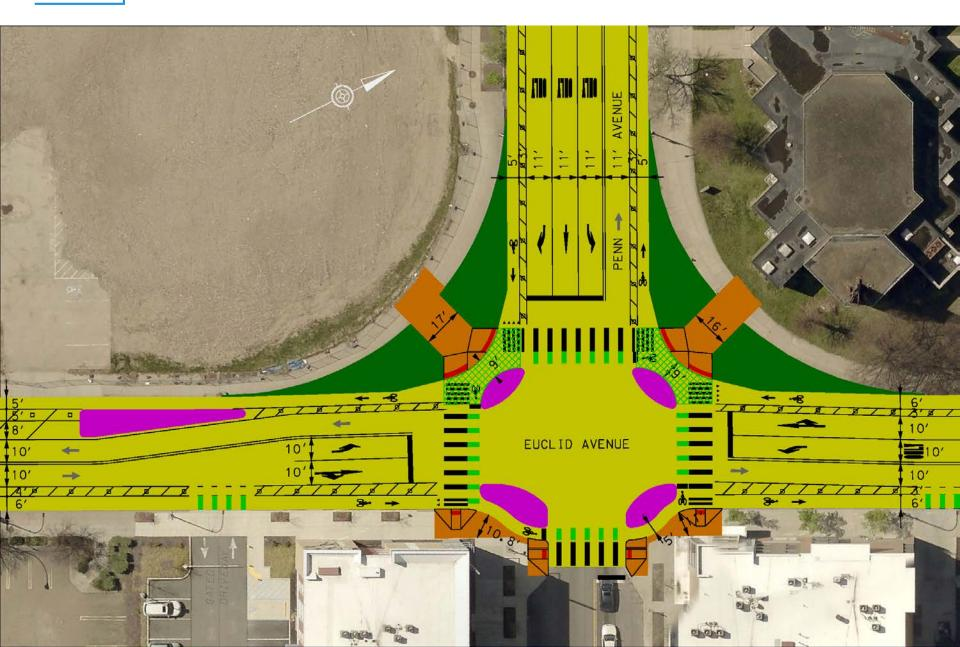
Ura After - Euclid Ave Intersection with Station Street and Rural Street



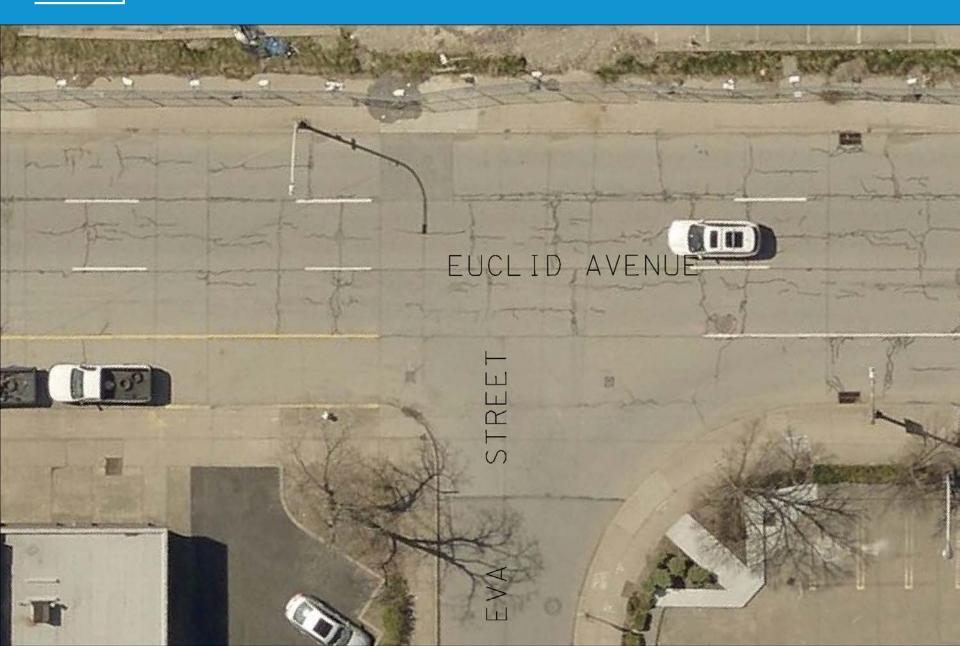
Ura | Before - Euclid Ave Intersection with Penn Ave



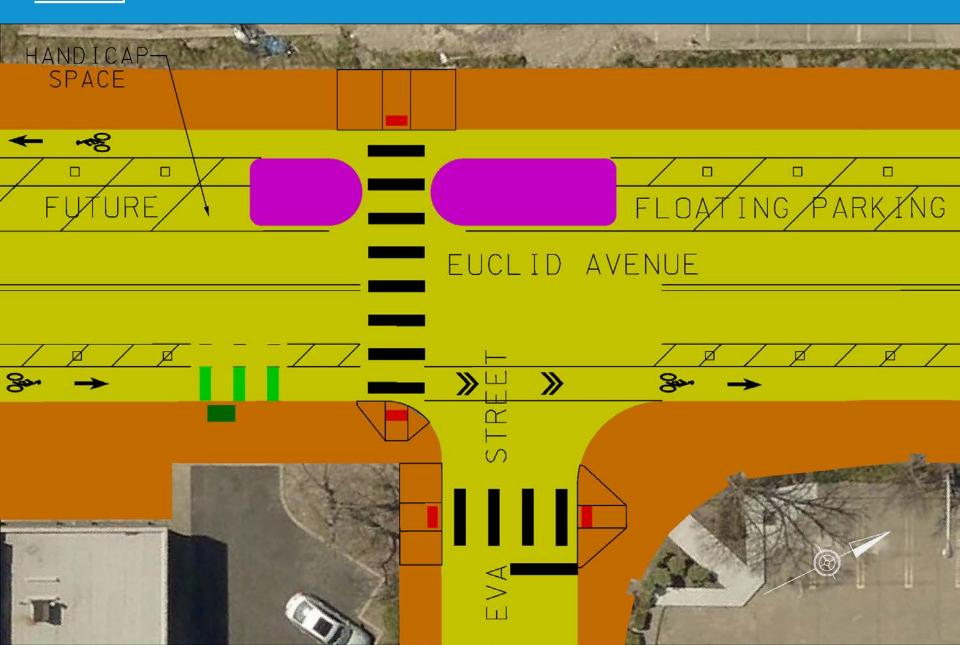
Ura After - Euclid Ave Intersection with Penn Ave




Ura Before - Euclid Ave Intersection with Eva Street



Ura After - Euclid Ave Intersection with Eva Street




Ura Before – Euclid Ave From Centre Ave Past Baum Blvd



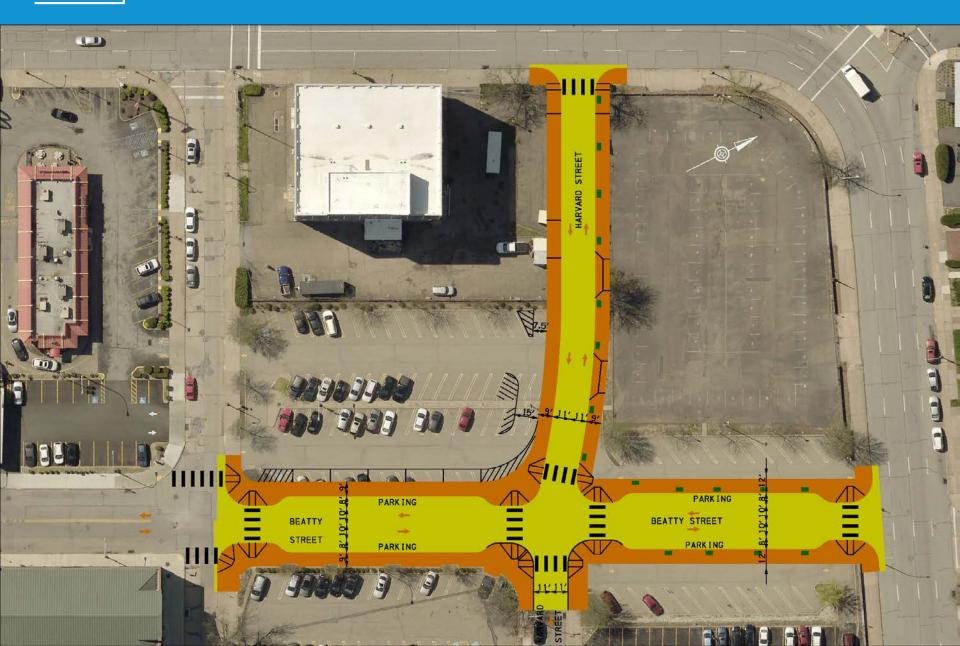
Ura After – Euclid Ave From Centre Ave Past Baum Blvd



Ura Before – Intersection of Harvard Street and Beatty Street



Ura After – Intersection of Harvard Street and Beatty Street





2018 - Ongoing Review

2019 – Bidding and Construction



Contacts:

Kryn Sausedo Project Manager ksausedo@ura.org 412.255.6554

McGarry Luginski Project Engineer mluginski@ura.org 412.255.6439



Questions?

